

GALAXY ONBOARD

Land With Answers

Real Time. All The Time.

Galaxy Onboard is designed for Airborne Lidar applications that demand real-time data, and businesses who want to increase their ROI with the ability to produce and deliver projects faster. Galaxy Onboard extends the industry-leading Galaxy sensor into a full workflow solution by processing and quality-controlling full-resolution point cloud data in real time.





PATA QC Quality Control data in real-time with Galaxy Onboard Reduces schedule delays by providing feedback on data quality for immediate rejections and re-flights.

Acceleration

By reducing data processing and automating manual and error prone work, Galaxy Onboard accelerates project deliverables by generating full resolution data in real time. This data can be used as a preliminary deliverable, enabling more efficient QC and post-processing. For time-critical and emergency applications, Galaxy Onboard alleviates processing time and shortens time to insight allowing response crews to engage faster than ever.

Confidence

With the introduction of features like Spec Doc and Status Strips, Galaxy Onboard can quickly reveal obscure information about the quality of data being acquired in real-time. This provides confidence in data by enabling field rejections and better prediction of reflights while in the air. Access to flight line progress and data quality information at a glance reduces guess-work and mental duress on the flight crew and provides an instantaneous method for decisions on reflight or approve and send-to-office decisions.



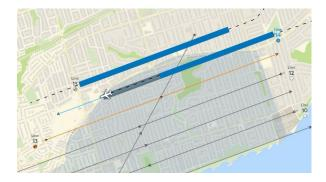
So Easy, Everyone Can Use It

Galaxy Onboard was designed to be user-friendly without compromising on its productivity. The inclusion of new features designed to be intuitive and easy to learn reduces the cognitive load in decision-making during flight.



Real-time Point Cloud Processing

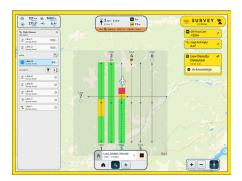
Faster than data collection for low density applications. As fast as data collection for typical density applications.



- Deliver a preliminary full resolution dataset and a report immediately after landing with in-air processing
- Execute on a larger volume of projects more efficiently.
- Provide answers during emergencies (flooding, hurricanes, forest fires, defense) by making data immediately available for response.

Real-time Status Strip

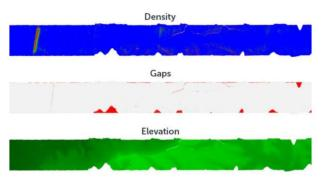
Define pass, fail, and warning criteria at flight planning stage and Galaxy Onboard quality controls the data instantaneously by leveraging that defined criteria for density and gaps.



- Confidently re-fly data that is flagged as not meeting spec in the Status Strip ultimately reducing schedule delays.
- Reduce field cost and procedure complexity by immediately actioning the QC Report.

QC Report

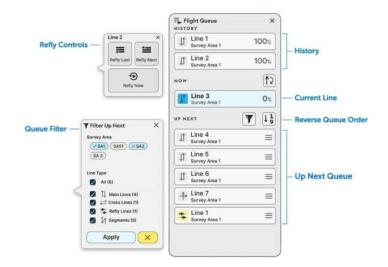
Galaxy Onboard produces a comprehensive QC Report including density, gap, and elevation maps.



- Reduce field cost and procedure complexity by immediately actioning the QC Report.
- Delivers of a snapshot of project progress and data quality thus empowering analysts to quickly respond to project schedule.

Flight Queue

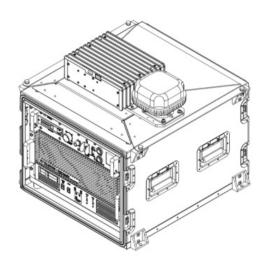
- Real-time visibility into flight plan progress and flexibility to work around weather and air traffic constraints.
- User-vetted interface and workflow that is intuitive, reduces training requirements.

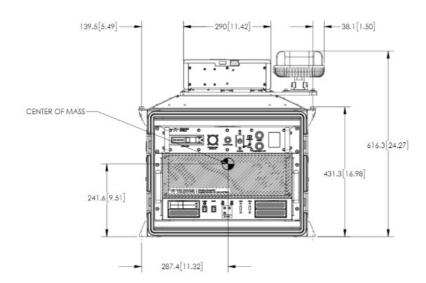




SPECIFICATIONS

| SWaP | |
|------------------------------------|---------------|
| Height (mm / inches) | 616.3 / 24.27 |
| Width (mm / inches) | 590 / 23.23 |
| Depth (mm / inches) 1 | 781 / 30.84 |
| Weight (kg / lbs) ² | 68 / 148 |
| Average Power (watts) ³ | 1010 |
| Max Power (watts) ³ | 1180 |





Teledyne reserves the right to make changes at any time without notice. Copyright © Teledyne. All rights reserved. 2024 02 09.

¹ includes 150 mm/6 inches of cable clearance 2 includes cables, crate, iXController, wireless Access Point and uPDU 3 includes Galaxy sensor and Onboard computer. at 28 VDC. 4band camera will increase to 1120 w Avg, 1320 w Max